



50 States Minibook Activity Pack

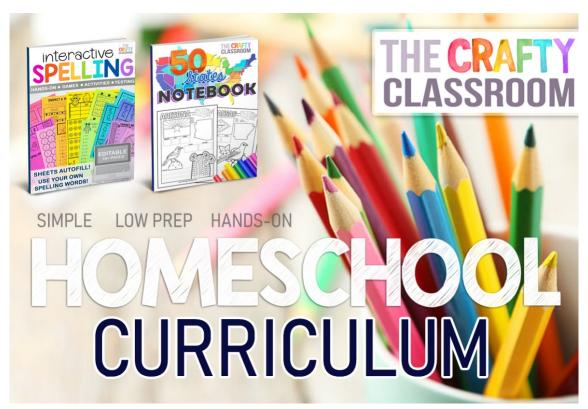
Full Copyright Valerie McClintick LLC


Images & Fonts Full Copyright: Valerie McClintick LLC, Keeping Life Creative, Dancing Crayon Designs, Jax & Jake, 35 Corks Art Studio

Contents of this download are not to be stored in any sort of file sharing system or printed in mass quantity. **Piracy Copyright Laws Apply**, do not link directly to this PDF file, or in any manner present this file as your own digital content. Images hold full copyright and are not to be manipulated or altered in any way. You may not distribute this file in digital or physical format. This digital file, or the printed variation is not to be sold, or given away freely in any manner, including selling or giving away as a preassembled version of the product. This file is for your own personal homeschool, classroom, or educational use only. Please ensure you have purchased the proper licensing for classroom use.

For all copyright questions, please contact Valerie McClintick LLC: support@thecraftyclassroom.com

Visit our **Shop** for more Hands-On Learning:





Product Features:

Our 50 States Minibook Pack teaches fun facts about all 50 States in an exciting and interactive way. With over 550 pages of highly engaging and hands-on state resources for history and geography lessons, your students will explore all USA states and their unique features. Students start by finding and marking the state capitals, learning how to sign and spell the state in ASL, color, and so much more. These fifty states minibooks allow students to build their own state notebooks, journals, or state reports. Children will simply research, color, and write about each state animal, capital, tree, flower, bird, landmarks, insects, and more! Plus, they'll learn how to sign and spell the state in American Sign Language.

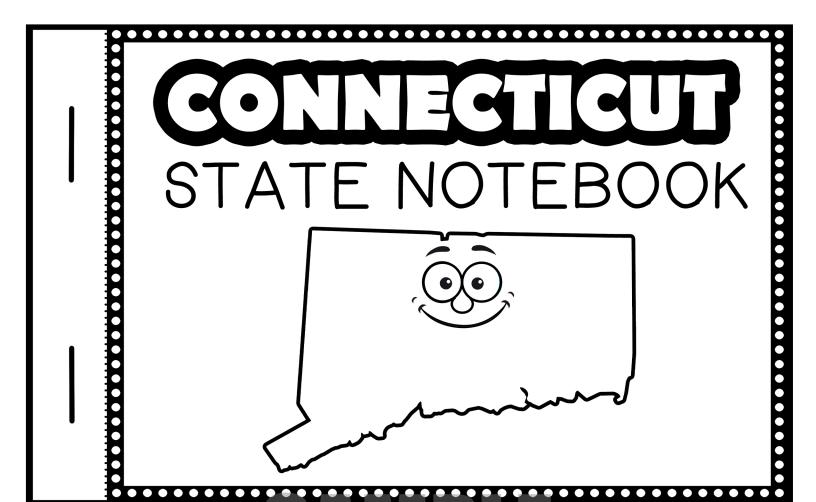
Needs:


Students will need a set of colored pencils, markers, or crayons.


How to Use:


These minibooks can be used as a supplement or unit study on a daily or semi-daily basis. Students will easily increase their knowledge on all fifty states by learning their geography, capital, flower, bird, and much more! Our 50 States minibooks are so much fun to assemble! To assemble, simply print all pages in order, stack each state's pages, and staple on the designated lines. Cut in half horizontally for two complete minibooks.

These versatile minibooks can be used as morning work, learning stations, and take-home papers. Our 50 states activities are designed to build students' knowledge of all U.S.A.'s 50 States. Reinforce their learning with Nifty Fifty States songs and readily available maps.









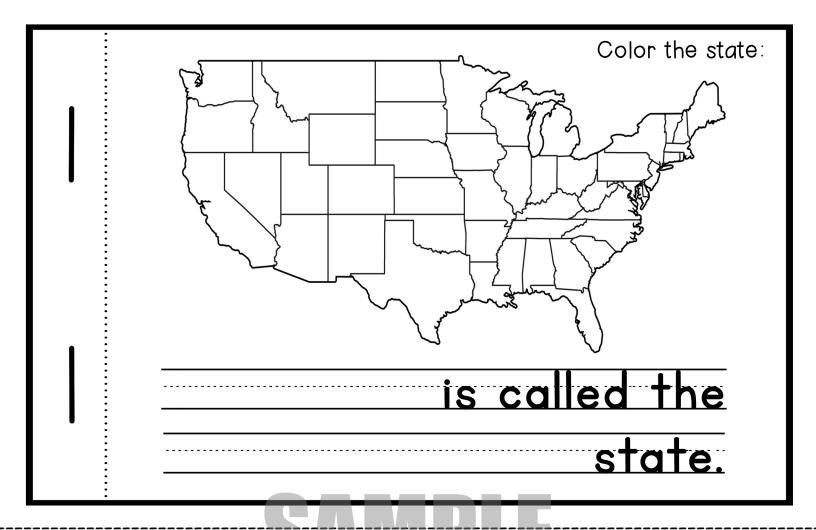


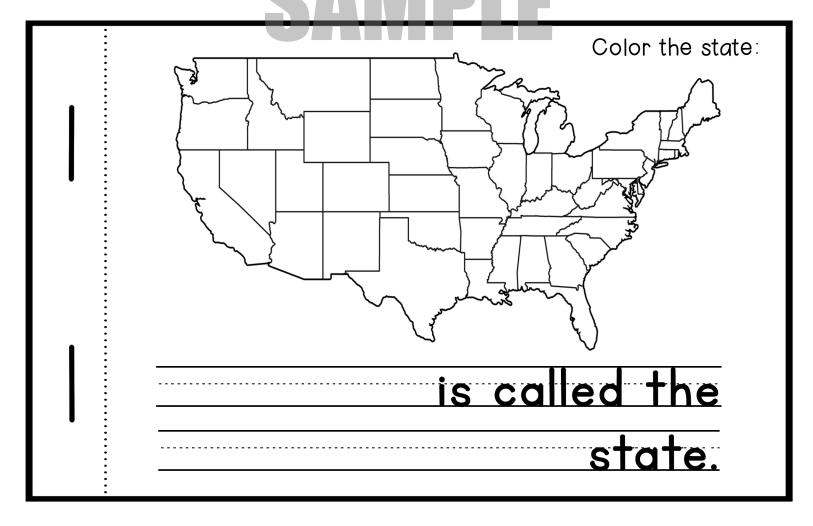








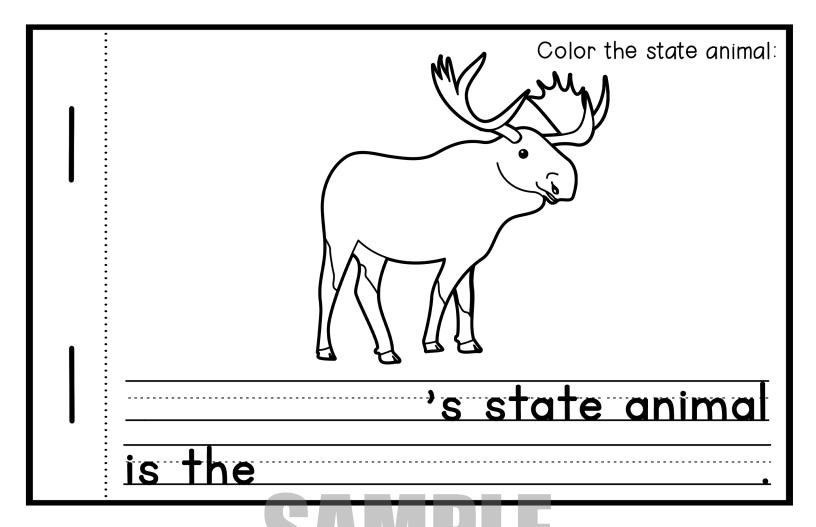


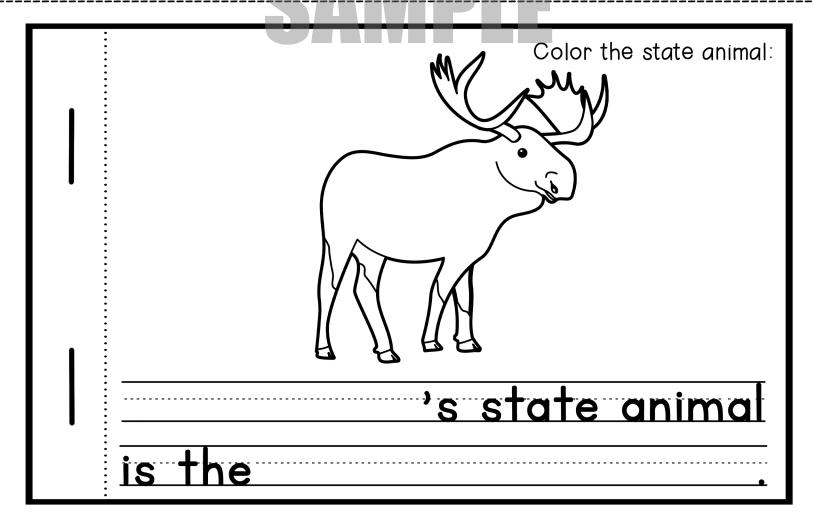





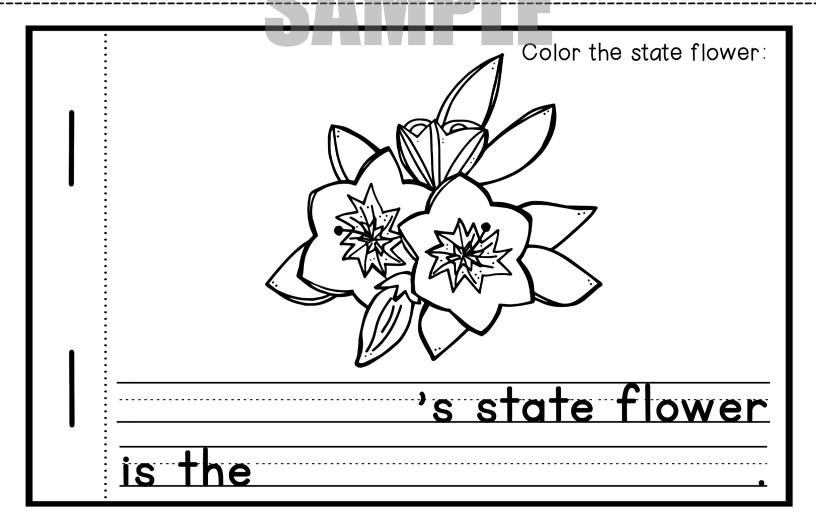


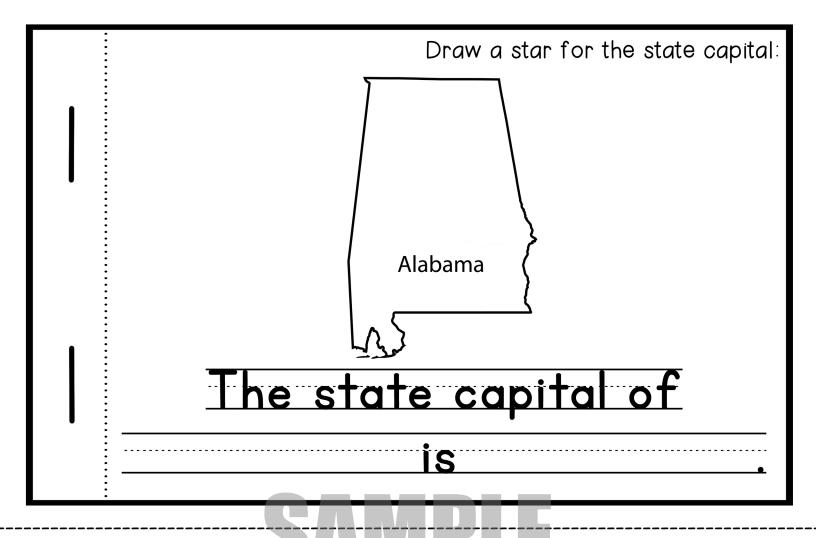












Draw a star for the state capital:
The state capital of is

